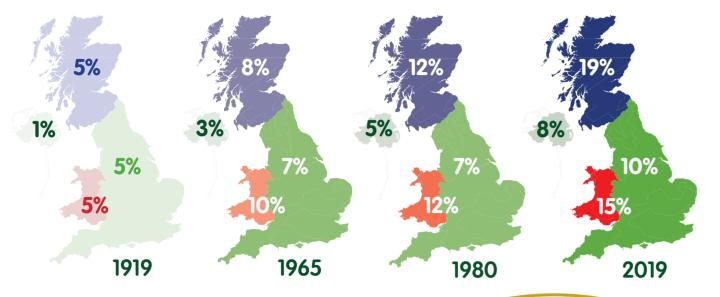
Forestry Facts & Figures 2019

Woodland area

The area of woodland in the UK now stands at 3.17 million hectares. This represents 10% of the land area in England, 19% in Scotland, 15% in Wales and 8% in Northern Ireland.

Changes in woodland area in the UK over time



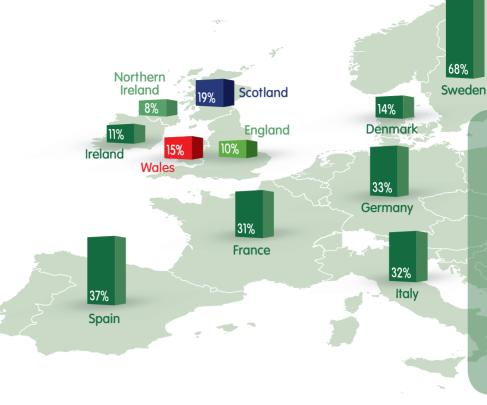


Conifers and broadleaves

The overall proportion of conifers and broadleaves is half and half across the UK, but these proportions vary in each country.

Wood production

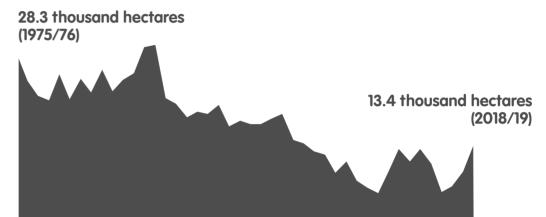
Public Private



Forest and woodland area in the UK has increased from a low of 5% in 1919 – the year the Forestry Commission was established – to 13% today. The UK's forest cover is among the lowest of any country in Europe.

73% Finland

New planting in the UK



Forest and woodland certification

44% of forests and woodland in the UK are certified by the international sustainability standards FSC and PEFC. The majority of certified woodland is in public ownership.

